ει/ΖΟ

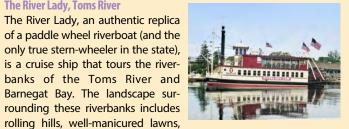
P.O. BOX 600 1035 Parkway Avenue of Transportation New Jersey Department Program Coordinator Bicycle & Pedestrian New Jersey please contact:

For more information on bicycling in



Jersey Shore **Explore the**





and uniquely designed homes, many dating back to the turn of the century. For more information visit http://riverlady.com

Island Beach State Park

The River Lady, Toms River

Although not directly on the tour route, this state park presents the opportunity for a wonderful side trip. Stretching for 10 miles between the Atlantic Ocean and the Barnegat Bay, it is one of the last significant patches of barrier island ecosystem remaining in New Jersey and is home to the state's largest osprey colony. The park's dunes and white sand beach are attractive to swimmers, sunbathers, and surfers. Modern bathhouses, beach access ramps, a mile of beach with lifeguards, historic buildings, trails, diverse wildlife, and interpretive programs make this park worth exploring.

Traders Cove Marina & Park, Brick Township

This 11.5-acre municipal park with spectacular bay views features a public boat ramp, a travel lift, a walking path, picnic benches, parking facilities, landscaping, and a new ADA-compliant playground believed to be the largest boundless playground on the Barnegat Bay. It also provides easy access to the recently reopened F and T Coves, which are managed by the United States Fish and Wildlife Service.

Mantoloking Bridge County Park and Fishing Pier, Brick Township

This recently renovated county park, adjacent to Traders Cove Marina & Park, provides a recreational area on the Brick side of Mantoloking Bridge. Appealing to those looking to fish, crab, or sightsee, the park features a 70-foot fishing and crabbing pier, a boardwalk, picnic area, sun shade, gazebo, indoor bathrooms, and lighted paths.



Just blocks from Stanley H. "Tip" Seaman Park lies this Victorian style

shopping mall. The mall's collection of 18 unique shops offer a novelty

shopping experience where you can shop, eat, and relax all in one

This multi-use trail runs along the 15.6 mile abandoned rail corridor of

the Barnegat Branch Division of the Central Railroad of New Jersey

between Barnegat and Toms River. While only 7.22 miles of the trail

Plan ahead.

Read the route directions before beginning the ride.

bicyclist has the same rights and responsibilities as a motor against it. Obey all traffic signs and signals. In New Jersey, a Obey all rules of the road! Keep right; ride with traffic, not **Obey safety laws.**

vehicle driver.

Show your intention clearly when turning and **Use signals.**

changing lanes.

must wear a safety helmet.

bicycle or is a passenger on a bicycle, or is towed by a bicycle In New Jersey, anyone under 17 years of age that rides a Helmet Law.




peak commuter traffic times or shore seasonal traffic times. low traffic volume roads. However, be careful if you bicycle during Plan trips to avoid peak traffic hours. This route generally utilizes Be aware of traffic patterns.

Conditions listed in this route were effective at publishing. resurfaced, more development leads to increased traffic. continually change: pavements deteriorate, roads are quality bicycle touring experience. However, road conditions attempt has been made to select roads that can provide a user and suggested route. In preparing this route, every and takes no responsibility for the safety and fitness of the free from conditions that may be a hazard to bicycle traffic The NJDOT does not guarantee that the route is completely Be aware of road conditions.

and trail users, especially children, pedestrians, and joggers. Share the road/trail.

Be aware of and respect the rights and safety of other road



Transportation

Department of

Vew Jersey

Explore the Jersey

Tuckerton to Brick


to Brick

Tuckerton

This ride follows the Barnegat Bay front from Stanley H. "Tip" Seaman County Park in Tuckerton to Mantoloking Bridge County Park in Brick Township. Traversing communities which are distinguished as both Coastal Pinelands communities and as part of the "Jersey Shore", this 47-mile route offers access to a range of activities on the mainland, at the bay, and on the coast.

Riding through the coastal Pinelands towns, you can discover unique maritime traditions of the past and present and experience the relationship between culture and nature on the Barnegat Bay. Constructed mainly on the flat terrain of a historic rail corridor, most of this ride parallels the Barnegat Bay. Free parking and indoor bathrooms are available at the start and end points of this ride.





Stanley H. "Tip" Seaman County Park, Tuckerton

Located on the western

shore of Tuckerton's Lake Pohatcong, Stanley H. "Tip" Seaman County Park is a jewel in the Ocean County Parks System. This 22-acre park provides a range of amenities which includes fishing, an open play area, picnic area, shuffleboard, a small boat launch, and walking paths. The park is best known as home to the Annual Ocean County Decoy and Gunning Show. This two-day event in September draws exhibitors and visitors from the entire eastern coastline and beyond and has been named as one of the top 100 events in North America.

Tuckerton Seaport & Baymen's Museum, Tuckerton

This 40-acre site includes 17 historic and recreated buildings representing the maritime culture of the Barnegat Bay region. Connected by a boardwalk, the village features a maritime forest and wetlands nature trail, two houseboats, a decoy gallery, a working boatworks building, decoy carving workshops, and the recreated Tucker's Island Lighthouse. You can also explore the New Jersey Surf Museum, with exhibits covering the origins of surfing, its close connection with the environment, and the science behind ocean waves. A large collection of historical surfboards are on display along with memorabilia and surf art. For more information, call 609-296-8868.

have been constructed in sections through Barnegat, Ocean, and Berkeley Townships, and Beachwood Borough, the trail will be extended to its full length in future construction phases. This 10-foot wide trail has a stone dust surface and features several designated parking areas, benches, bicycle parking, mile markers, and interpretive

Village Shops, Tuckerton

Barnegat Branch Trail

Edwin B. Forsythe National Wildlife Refuge - Barnegat

Observation Platform, Barnegat

stop. For more information, call 609-294-9096.

signs. This observation platform, carefully tucked along Bayshore Drive

between Ridgeway and Edison Avenues, overlooks a 300-acre freshwater marsh. Located in one of the Atlantic Flyway's most active flight paths, visitors in the spring and fall may observe migratory birds

stopping to rest and feed. Open daily from sunrise to sunset.

Barnegat Bay Beach, Barnegat Township

This free municipal bathing beach is not only a great spot for swimming and sunbathing in summer months, it's also an optimal location for bay views and bird-watching year-round. By standing on the water's edge you can view the Barnegat Lighthouse across the bay.

Huddy Park, Toms River Township

This historic site located along the river in downtown Toms River was the site of an attack by the British during the Revolutionary War. Today, you can sit on a picnic bench or under the gazebo to enjoy the view of the river or go crabbing or fishing. Between May and October, the parking lot is the site of the downtown Toms River Farmers Market.

Explore the Jersey Shore by Bicycle: Tuckerton to Brick

